

### **Dashboard**

### **Craig Nazareth**

Bridge Safety Inspection & Ratings Database Information Manager

Craig.Nazareth@dot.ri.gov



### **Dashboard**

# Where to start, What did they what to see

The Question of what information do they what to see? And see fast. Is were we started



### Bridges > RIDOT Bridge Dashboard

### RIDOT Bridge Dashboard

#### Summary

#### Inventory

NBI BRIDGES	Count
NBI Structures	781
Non-NBI Structures	443
Total	1,224

#### **NBI NHS Bridges**

Bridges on the NHS	Count
NBI-NHS	418
Non-NBI-NHS	139
Total	557

#### **NBI Bridges**

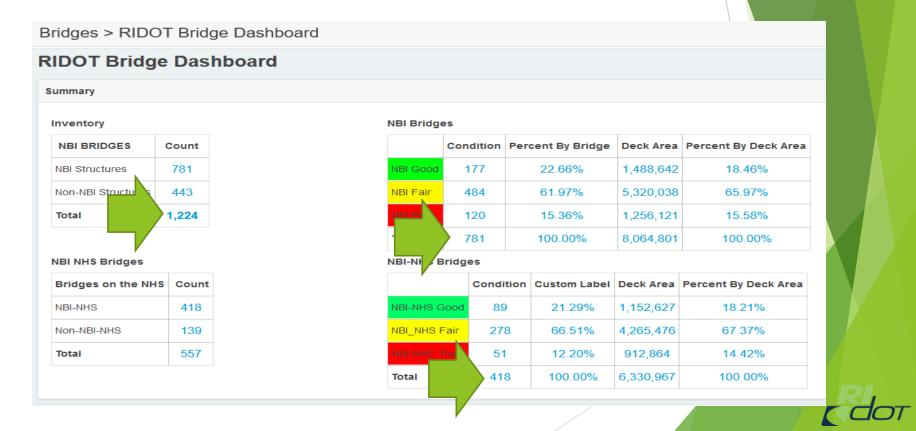
	Condition	Percent By Bridge	Deck Area	Percent By Deck Area
NBI Good	177	22.66%	1,488,642	18.46%
NBI Fair	484	61.97%	5,320,038	65.97%
NBI Poor	120	15.36%	1,256,121	15.58%
Total	781	100.00%	8,064,801	100.00%

#### **NBI-NHS Bridges**

	Condition	Custom Label	Deck Area	Percent By Deck Area
NBI-NHS Good	89	21.29%	1,152,627	18.21%
NBI_NHS Fair	278	66.51%	4,265,476	67.37%
NBI-NHS Poor	51	12.20%	912,864	14.42%
Total	418	100.00%	6,330,967	100.00%



# The data that you are presenting and....



The Details that make up That piece of information, and with a simple click, you can have it exported to an Excel spreadsheet or view it on a map.

etails	ialis													
_	ridge Table Grid ridge condition count - total  Li Export  Li Export  Li Export  Li Documents													
-	Bridge ID \$	Facility Carried	Feature Intersected	Deck Area 🗢	Length \$	Deck Width \$	Inspection Date	Deck	Super \$	Sub \$	Culvert \$	Condition \$	Lat \$	Long \$
	Search	Search	Search	Search	Search	Search	Search	Search	Search	Search	Search	Search	Search	Search
	001101	US 1A BSTN NCK RD	WICKFORD COVE	2394	84	28.5	09/08/2022	6	5	5	N	Fair	41.568366	71.4521305
	107101	I-195 W to I-95 SB	Ramp SE,US 1,I-95 NB&SB	84634	1923.5	44	05/18/2023	7	7	6	N	Fair	41.8094333	71.4055111
	096601	MAIN ST	BLACKSTONE RIVER	2616	109	24	08/17/2022	N	5	5	N	Fair	41.8765187	71.3832798
	020851	RI 114A PLEASNT ST	TEN MILE RIVER	4994.8	88.67	56.33	12/21/2022	8	8	8	N	Good	41.82979722	71.34393889
	020101	PONTIAC AV	POCASSET RIVER	2322.4	38.06	61.02	10/28/2021	5	5	5	N	Fair	41.7598305	71.4433107
	065201	I-95 N&S & RAMP WS	O'CONNELL ST	8918.6	53.15	167.8	12/01/2021	6	5	5	N	Fair	41.8070722	71.4051222
	057851	I-95 NB	US 6,WOON RVR,AMTRAK	75511.4	1295	58.31	10/06/2022	8	8	8	N	Good	41.826325	71.41891944
	076101	MIDDLE RD	RI 4	10080	240	42	10/30/2022	6	5	6	N	Fair	41.6460441	71.487833
	054501	SLATER ST	I-95 NB & SB	5614.3	122.05	46	10/20/2021	5	6	6	N	Fair	41.872166	71.3961941
	049001	RI 2 NB BLD	PAWTUXET RIVER	5120.5	104.5	49	10/29/2021	6	5	6	N	Fair	41.7231937	71.4810687



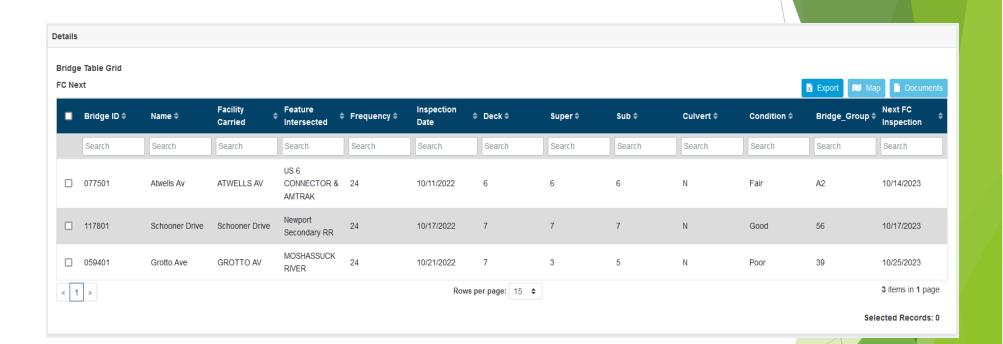
#### Inspections

NBI

#### Inspections Due

	Three Months Ago	Two Months Ago	Last Month	This Month	Next Months	Two Months	Three Months	Four Months	Five Months	Six Months
Routine Inspections	0	0	8	18	43	81	68	42	3	1
Fracture Critical	0	0	0	1	9	3	4	4	0	0
Underwater	0	0	0	0	0	1	0	0	0	0
Other Special	0	1	5	9	32	28	26	18	2	0





# WORK CANDIDATES

#### WorkCandidates

#### Bridges with Work Candidates done this Year

BRIDGES	Count
NBI Structures	170
Non-NBI Structures	44
Total	214

#### **Number of Work Candidates Completed**

BRIDGES	Work Candidates
NBI Structures	266
Non-NBI Structures	55
Total	321




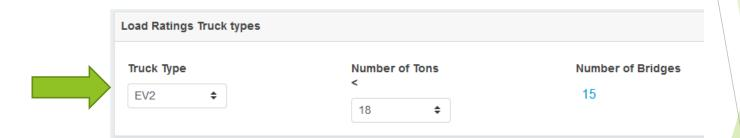
# WHAT DID THEY DO

Details												
Bridge	Bridge Table Grid											
NBI	NBI Sexport Map Document											
	Bridge \$	Structure Name \$	Facility Carried \$	Feature Intersected \$	NBISLEN \$	NHS_IND \$	Action \$	WORK_REC_DATE \$	WORK_COMP_DATE \$			
	Search	Search	Search	Search	Search	Search	Search	Search	Search			
	107101	Ramp WS	I-195 W to I-95 SB	Ramp SE,US 1,I-95 NB&SB	Υ	1	Clean/ Wash Bm Seat&Brg. Areas	06/19/2023	06/19/2023			
	107101	Ramp WS	I-195 W to I-95 SB	Ramp SE,US 1,I-95 NB&SB	Υ	1	Wash Deck	06/19/2023	06/19/2023			
	107101	Ramp WS	I-195 W to I-95 SB	Ramp SE,US 1,I-95 NB&SB	Υ	1	Clean&Flush Deck Drainage	06/19/2023	06/19/2023			
	020101	Pontiac Ave	PONTIAC AV	POCASSET RIVER	Υ	0	Repair Pothole	03/06/2023	03/06/2023			
	020101	Pontiac Ave	PONTIAC AV	POCASSET RIVER	Υ	0	Repair Pothole	05/18/2023	05/18/2023			
	020101	Pontiac Ave	PONTIAC AV	POCASSET RIVER	Υ	0	Repair Pothole	07/03/2023	07/03/2023			
	020101	Pontiac Ave	PONTIAC AV	POCASSET RIVER	Υ	0	Remove Vegetation	07/03/2023	07/03/2023			
	065201	O'Connell Street	I-95 N&S & RAMP WS	O'CONNELL ST	Y	1	Clean&Flush Deck Drainage	01/03/2023	01/03/2023			
	065201	O'Connell Street	I-95 N&S & RAMP WS	O'CONNELL ST	Y	1	Clean/ Wash Bm Seat&Brg. Areas	07/19/2023	07/19/2023			
	071201	Branch Ave	BRANCH AV	I-95 NB & SB	Υ	0	Wash Deck	05/10/2023	05/10/2023			



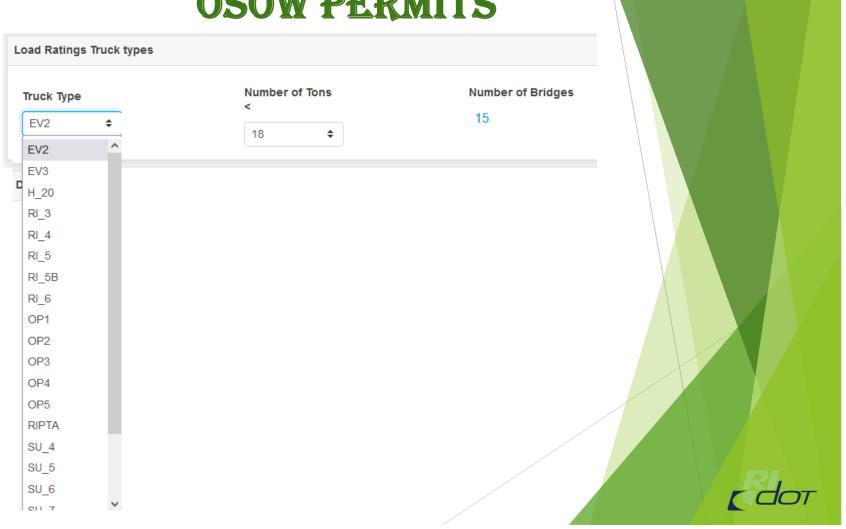
# OSOW PERMITS





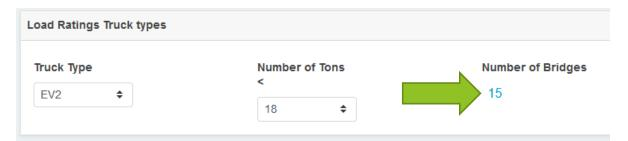


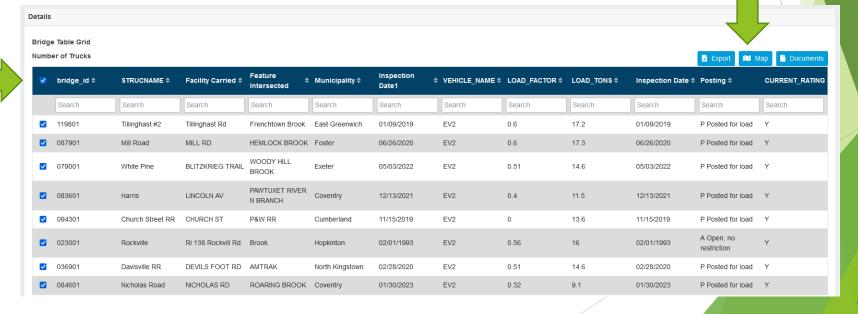
# OSOW PERMITS



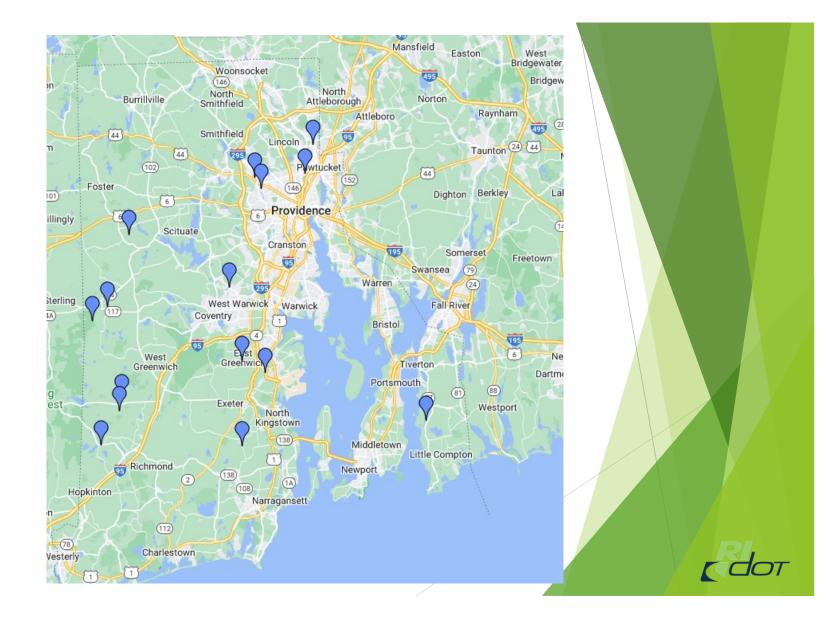
### OSOW PERMITS Load Ratings Truck types **Number of Tons** Truck Type **Number of Bridges** EV2 \$

## **OSOW PERMITS**









## **Questions?**



